#### Skagit River, Washington Sample in a

NPSEN-DB 

£

Same + Starte

### SEE DISTRIBUTION Ch, Engrg Div

#### 26 Nov 79 Total ( gp/3450

1.22

Searce Anna Car

a the second of the second sec

0

Co. Mary 75

1. Citizens of Skagit County, on 6 November 1979, voted 28.1 percent for and 71.9 percent against providing County Commissioners authority to obtain required local funding to construct the Skagit River, Washington, flood damage reduction project. District effort will be deferred on the project. Work in the various elements was examined to determine requirements for funds and time to complete activities. Funds requested by the various elements will be used to wind down the project and leave it in good condition to perhaps be continued sometime in the future (see inclosure 1).

2. Work now underway in your respective elements has been discussed between you or your representatives and Messrs. Towle or Cook, with the intent of determining which activities will be completed and which should be terminated. The following actions were agreed upon:

a. Operations Division: Return 404 material to Project Manager.

b. Real Estate Division: No further action required.

c. Engineering Division:

- (1) Design Branch:
- (a) Civil Design Section:
  - · Complete A/E Scope of Work (minus cofferdam des info).

14.85

- Document potential changes in levee alinement for Fir Is and.
- (b) Structural Design Section:
  - e Complete A/E Scope of Work for Fisher Slough drainage structure.
- (2) F&M Branch:


(a) Complete preparation of text and drawings for borrow. Complete investigation report.

(b) Complete preparation of text and drawings of foundation condition and test pile results.

(3) H&H Branch:

(a) Complete backwater profile of Skagit River which results from levee aligements displayed in GDM.

(b) Information requested for cofferdam design will not be completed.



#### ASEN-DB

SUBJECT: Skagit River, Washington

(c) Work request No. SK79-4 dated 27 August 1979 for general review is cancelled.

26 Nov 79

- (4) Planning Branch:
- (a) Regional Planning:
  - No action except see paragraph 3.
- (b) Environmental Resources:
  - Complete outstanding contracts for Cultural Resources.
- (5) Survey Branch:

(a) Survey data ordered via Work Request No. SK79-5 dated 27 August 1979 should be completed and placed in Survey Branch files.

3. All elements conducting post-GDM efforts should document and cross reference all material to permit future review.

4. All fiscal year (FY) 1980 charges to this project, other than for work described above, will not be accepted after 30 November 1979 without advance approval from the project manager.

#### R. P. SELLEVOLD, P.E.


DISTRIBUTION: Ch, Opns Div Ch, Real Estate Div Ch, Supply Div Ch, Design Br Ch, F&M Br Ch, Plng Br Ch, Survey Br

1 Incl

8.5

OFFICE DISTRIBUTION CONTINUED

2




# SKAGIT RIVER, WASHINGTON

SEN-DB Estimate - Construction General - Wind Do. 26 Nov 79 SUBJECT: Skagit River, Washington Dollars Required as of 9 November 1979

cc :		<b>3</b> 2	
Ch, Opns Div			llars
Ch, Real Estate Div	Sub.	Inhouse	TOWLE/EN-DB JW - 27 Her .
Ch, Supply Div			
Ch, Des Brandis Division	Y	1,600	COOKTEN-DE
Ch, Civil Des Sec		1,000	750
Ch, Structural Des Sec Ch, F&M Br	1,400		DERRICHEN-DB
Ch, H&H Br. Struct	200		01/ :
Regan	. 270		SELLS OLD/EN
Merkle · Fax Dr	15,000	15,000	NF
Ch, Pln Br	1. T.		ED-DB FILE
Ch, ERS Plng	17. 17.2 1.07	2,000	*
Ch, Survey Br	1,000		
WP Engrg (4333E)	1,000		
		227	* * *
d. Plansing Br		4,000	23.000
o Regional Ping		•	
o ERS Cult Res Contr			•
SR&A	1.450	141	
e. Survey Br	10 Marc	6,000	
0 3122 ET	6,000		
f. Project Mgt Groop	5,000	5,000	
Subtreal	58,800	33,600	کتبو: <i>ا</i>
1. Engineering Ind 25%		0.4.3	
Supr . 591		42.000	25
The total 1.14. 1.13.			
Sizeral		49.1.5.	
Non-CAT A Non-		- · · · · ·	
PROJECT TO TAL			. ز تو

3

P 002738



## SKAGIT RIVER, WASHINGTON

Estimate - Construction General - Wind Down

Dollars Required as of 9 November 1979

		· ·			
		Sub.	Inhouse	Contract	Total
1.	Engineering Division	۲. ۲			
	a. Design Br		1,600	<i>2</i>	
	o Civil	1,400			
	o Struct	200		21	
	b. F&M Br	15 000	15,000	*44L	-
	D. Fan Br	15,000	15,000		
•	c. H&H Br		2,000		
			-,	• 4	*
	o Hydraulics	1,000			
	o Hydrology	1,000			
	d. Planning Br		4,000	25,200	
	o Regional Plng	1,000			
	o ERS Cult Res Contr	25,200			
	SR&A	3,000			
8		0,000			
34	e. Survey Br		6,000		
		.*:			
	o BNRR Br	6,000			
	f. Project Mgt Group	5 000	5 000		
	1. Floject Mgt Group	5,000	5,000		
	Subtotal	58,800	33,600	25,200	
		20			
2.	Engineering Ind 25%		8,400		
	Subtotal		10 000	05 000	
	Subcocar		42,000	25,200	
3.	District O.H. 18.3%	36 - S	7,800		
	- 10% 23		( <del></del>		
	Subtotal		49,800	25,200	
4.	PROJECT TOTAL				675 000
4.	TROJECT TOTAL				\$75,000

P 002739

Inc/1

